Paper Specific Instructions

1. The examination is of 3 hours duration. There are a total of 60 questions carrying 100 marks. The entire paper is divided into three sections, **A**, **B** and **C**. All sections are compulsory. Questions in each section are of different types.

- 2. Section A contains a total of 30 Multiple Choice Questions (MCQ). Each MCQ type question has four choices out of which only one choice is the correct answer. Questions Q.1 Q.30 belong to this section and carry a total of 50 marks. Q.1 Q.10 carry 1 mark each and Questions Q.11 Q.30 carry 2 marks each.
- 3. Section B contains a total of 10 Multiple Select Questions (MSQ). Each MSQ type question is similar to MCQ but with a difference that there may be one or more than one choice(s) that are correct out of the four given choices. The candidate gets full credit if he/she selects all the correct answers only and no wrong answers. Questions Q.31 Q.40 belong to this section and carry 2 marks each with a total of 20 marks.
- **4. Section** C contains a total of 20 **Numerical Answer Type** (**NAT**) questions. For these NAT type questions, the answer is a real number which needs to be entered using the virtual keyboard on the monitor. No choices will be shown for these type of questions. Questions Q.41 Q.60 belong to this section and carry a total of 30 marks. Q.41 Q.50 carry 1 mark each and Questions Q.51 Q.60 carry 2 marks each.
- 5. In all sections, questions not attempted will result in zero mark. In **Section A** (MCQ), wrong answer will result in **NEGATIVE** marks. For all 1 mark questions, 1/3 marks will be deducted for each wrong answer. For all 2 marks questions, 2/3 marks will be deducted for each wrong answer. In **Section B** (MSQ), there is **NO NEGATIVE** and **NO PARTIAL** marking provisions. There is **NO NEGATIVE** marking in **Section C** (NAT) as well.
- **6.** Only Virtual Scientific Calculator is allowed. Charts, graph sheets, tables, cellular phone or other electronic gadgets are **NOT** allowed in the examination hall.
- 7. The Scribble Pad will be provided for rough work.

GG 1/14

SECTION - A

MULTIPLE CHOICE QUESTIONS (MCQ)

Q. 1 – Q. 10 carry one mark each.

Q.1 Which of the following is associated with a divergent plate boundary?		y?		
	(A) Ridge	(B) Trench	(C) Island arc	(D) Accretionary prism
Q.2	Shear waves do no	ot travel through the		
	(A) upper continer (C) lower mantle	ntal crust	(B) upper mantle (D) outer core	
Q.3	Fossils of burrows a	and footprints are know	n as	
	(A) pseudofossils	(B) coprolites	(C) body fossils	(D) trace fossils
Q.4	Horst and graben st	ructures are typically fo	ormed by	
	(A) normal faulting (C) reverse faulting		(B) strike-slip faulti (D) thrust faulting	ng
Q.5	Dicroidium is known from the			
	(A) Pachmarhi Formation(C) Panchet Formation		(B) Raniganj Forma (D) Denwa Formati	
Q.6	Permian is a/an			
	(A) Eon	(B) Era	(C) Epoch	(D) Period
Q.7	Polymorphic miner	als have		
	(B) different crystal(C) identical crystal	forms and identical conforms and different conform and different comform and identical conform and identical conform and identical conform and identical conformation.	mpositions npositions	
Q.8	Turbidites commonly form in			
	(A) fluvial environment (C) tidal flat environment		(B) deep marine env (D) beach environm	

GG 2/14

- Q.9 Which of the following is the fundamental constituent of humic coal?
 - (A) Mineral matter
- (B) Maceral
- (C) Lithotype

Group II

- (D) Kerogen
- Q.10 Which of the following mineral assemblages characterizes blueschist facies metamorphism of a mafic rock?
 - (A) Glaucophane + lawsonite
- (B) Hornblende + plagioclase \pm epidote \pm garnet

(C) Omphacite + garnet

(D) Phengite + chlorite + garnet

Q. 11 - Q. 30 carry two marks each.

Group I

Q.11 Match the geomorphic features in Group I with corresponding environments in Group II.

	P. Eskers Q. Natural levee R. Chenier ridge S. Plug dome	1. Beach 2. Volcanic 3. Glacial 4. Fluvial	
(A)	(B)	(C)	(D)
P-3	P-3	P-2	P-2
Q-4 R-1	Q-1 R-4	Q-1 R-4	Q-4 R-1
S-2	S-2	S-3	S-3


Q.12 Match the bivalves in Group I with their modes of life in Group II

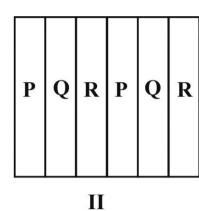
	Group I P. Gryphaea Q. Mya R. Mytilus S. Pecten	Group II 1. Swimming 2. Unattached, free-lying 3. Burrowing 4. Sessile byssate	
(A)	(B)	(C)	(D)
P-4	P-4	P-2	P-2
Q-1	Q-3	Q-3	Q-1
R-2	R-2	R-4	R-4
S-3	S-1	S-1	S-3

- Q.13 Which of the following changes occurred during the evolution of Equidae?
 - (A) Number of lateral digits or toes increases
- (B) Decrease in hypsodonty
- (C) Lengthening of skull in front of the orbit
- (D) Limb ratios remained constant

GG 3/14

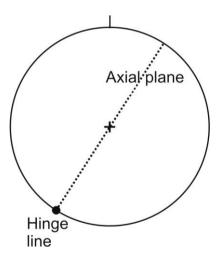
- Q.14 Which of the following rocks occurs typically in a ductile shear zone?
 - (A) Gouge
- (B) Breccia
- (C) Pseudotachylite
- (D) Mylonite
- Q.15 Figures I, II and III are the outcrop patterns of three inclined beds P, Q and R on a flat ground. P is the oldest and R is the youngest amongst these beds. Identify the correct option that explains repetition of beds in the figures.







- (A) I- anticline; II- syncline; III- fault
- (B) I- syncline; II-anticline; III- fault
- (C) I- fault; II- anticline; III- syncline
- (D) I- syncline; II- fault; III-anticline
- Q.16 The figure shows stereographic projections of the axial plane and the hinge line of a fold. Which one of the following folds is represented in the figure?



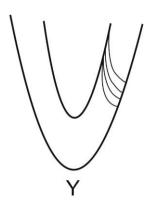
- (A) Upright plunging
- (C) Reclined

- (B) Upright non-plunging
- (D) Recumbent

GG 4/14

Q.17 Figures X and Y show profile sections of folds traced by two cross-bedded sandstone beds. Which one of the following is the correct interpretation?



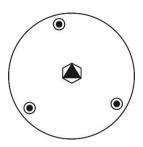


- (A) X- Antiformal anticline; Y- Antiformal syncline
- (B) X- Antiformal anticline; Y- Synformal syncline
- (C) X- Overturned antiform; Y- Overturned synform
- (D) X-Antiformal syncline; Y-Synformal anticline
- Q.18 On a geological map of a flat area, the plunge direction of an antiformal anticline is
 - (A) towards the fold closure
 - (B) away from the fold closure
 - (C) towards the dip direction of the left limb
 - (D) towards the dip direction of the right limb
- Q.19 Match the Precambrian lithounits in Group I with corresponding cratons in Group II.

	Group I P. Kolhan Gr Q. Debari Gro R. Bababuda S. Sukma Gro	oup n Group	Group II 1. Aravalli 2. Bastar 3. Singhbu 4. Dharwar	ım
(A)	(B)	(C)		(D)
P-2	P-3	P-3		P-2
Q-4	Q-4	Q-1		Q-1
R-1	R-1	R-4		R-4
S-3	S-2	S-2		S-3

GG 5/14

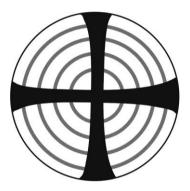
Q.20 The stereographic projection given below represents a



- (A) trigonal rhombohedron
- (C) trigonal dipyramid

- (B) hexagonal scalenohedron
- (D) hexagonal dipyramid

Q.21 Which of the following minerals exhibits the optic interference figure given below?



- (A) Quartz
- (B) Diopside

Group-I

(C) Garnet

Group-II

(D) Orthoclase

Q.22 Match the minerals in Group I with corresponding characteristic properties in Group II.

	Oroup-1	Oit	/up-11
	P. Labradorite	1.	High specific gravity
	Q. Actinolite	2.	Play of colors
	R. Fluorite	3.	Acicular habit
	S. Barite	4.	Four sets of cleavage
(A)	(B)	(C)	(D)
P-4	P-4	P-2	P-2
Q-1	Q-1	Q-3	Q-3
R-2	R-3	R-4	R-1
S-3	S-2	S-1	S-4

GG 6/14

Q.23 Match the metamorphic rocks in Group I with corresponding parent rocks in Group II.

	Group-I	Group-II	
	P. Amphibolite	1. Marl	
	Q. Khondalite	2. Shale	
	R. Calc-gneiss	3. Sandstone	
	S. Quartzite	4. Basalt	
(A)	(B)	(C)	(D)
P-4	P-4	P-2	P-4
Q-3	Q-2	Q-4	Q-3
R-1	R-1	R-1	R-2
S-2	S-3	S-3	S-1

Q.24 Match the fuels in Group I with corresponding areas of occurrence in Group II.

	Group I	Group II	
	P. Uranium	1. Vastan, Gujarat	
	Q. Lignite	2. Singrauli, Madhya Prado	esh
	R. Bituminous Coal	3. Digboi, Assam	
	S. Petroleum	4. Jaduguda, Jharkhand	
(A)	(B)	(C)	(D)
P-4	P-4	P-3	P-2
Q-1	Q-1	Q-4	Q-4
R-3	R-2	R-2	R-1
S-2	S-3	S-1	S-3

Q.25 Match the features in Group I with their characteristic rocks / rock suite in Group II.

Group II

Group I

	P. Continental arc		1. Olivine tholeiite
	Q. Mid-oceanic ridge	e	2. Alkaline rock
	R. Collision zones		3. Andesite
	S. Continental rift		4. Ophiolite
(A)	(B)	(C)	(D)
P-2	P-1	P-3	P-3
Q-1	Q-3	Q-1	Q-2
R-3	R-4	R-4	R-1
S-4	S-2	S-2	S-4

GG 7/14

Q.26 Which of the following statements are correct?

Group I

- I. In a planar tabular cross-bedding, the upper and lower bounding surfaces are planar and parallel
- II. In a planar tabular cross-bedding, the upper and lower bounding surfaces are planar but not parallel
- III. In a trough cross-bedding, both the upper and the lower bounding surfaces are curved
- IV. In a trough cross-bedding, the upper bounding surface is planar and the lower bounding surface is curved

Group II

- (A) II and III (B) II, III and IV (C) I, II and III (D) I, III and IV
- Q.27 Match the sedimentary structures in Group I with the corresponding processes in Group II.

	-	<u> </u>	
	P. Stromatolite	1. Desiccation	
	Q. Flute cast	Liquefaction	
	R. Mud crack	3. Biostratificat	tion
	S. Dish and pillar	4. Erosion	
			(-)
(A)	(B)	(C)	(D)
P-3	P-3	P-4	P-2
Q-4	Q-4	Q-3	Q-3
R-1	R-2	R-1	R-4
S-2	S-1	S-2	S-1

- Q.28 An ore mineral has the following physical properties: (1) metallic lustre, (2) steel-grey color, (3) two sets of octahedral cleavage, (4) high specific gravity, and (5) makes mark on paper. Identify the ore mineral.
 - (A) sphalerite (B) magnetite (C) galena (D) bornite
- Q.29 Which of the following are the characteristics of a typical porphyry copper deposit?
 - I. Associated with granitic rocks
 - II. Low-grade and high tonnage of ore
 - III. Presence of alteration zones
 - IV. Occurrence in convergent tectonic setting
 - (A) II only (B) I and IV only (C) I, II, III and IV (D) I, III and IV only

GG 8/14

Q.30 Match the metal deposits in Group I with the corresponding processes in Group II.

	Group I	Gr	oup II
	P. Aluminum	1. I	Mechanical concentration
	Q. Iron	2. 0	Contact metasomatism
	R. Tungsten	3. I	Residual concentration
	S. Thorium	4. 0	Chemical sedimentation
(A)	(B)	(C)	(D)
P-1	P-3	P-3	P-2
Q-3	Q-4	Q-4	Q-3
R-2	R-2	R-1	R-4
S-4	S-1	S-2	S-1

SECTION - B MULTIPLE SELECT QUESTIONS (MSQ)

Q. 31 – Q. 40 carry two marks each.

- Q.31 Which of the following statement(s) is/are correct for a plot of (87Sr/86Sr) versus (87Rb/86Sr) of a rock which has evolved in a closed system?
 - (A) The slopes of the lines of evolution for the minerals in the rock are all equal and positive
 - (B) The slopes of the lines of evolution for the minerals in the rock are all equal and negative
 - (C) The slope of the isochron is identical in direction to the slope of the lines of evolution for the minerals in the rock
 - (D) The slope of the isochron is opposite in direction to the slope of the lines of evolution for the minerals in the rock
- Q.32 Which of the following statements is/are correct with reference to subsurface water?
 - (A) The perched water table occurs below the water table
 - (B) Vadose water occurs in the zone of aeration
 - (C) For significant groundwater underflow, the medium must be highly permeable
 - (D) Intersection of the water table with the land surface can result in the formation of a spring
- Q.33 Which of the following geomorphic features indicate(s) the presence of a fault?
 - (A) Triangular facets

(B) Sudden topographic jump

(C) Ox-bow lake

(D) Point bar

- Q.34 Which of the following gastropods has/have siphonal canal?
 - (A) Cerithium
- (B) Cypraea
- (C) Fusus

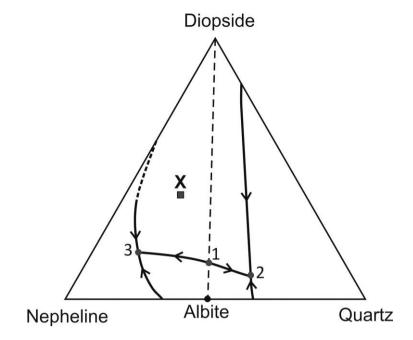
(D) Murex

GG 9/14

- Q.35 Which of the following is/are mode(s) of preservation of fossils?
 - (A) Small organisms get trapped on viscous resins secreted by trees
 - (B) Leaves preserved as thin films of carbon
 - (C) Negative impressions of hard parts of organisms
 - (D) Mineral growths that branch like ferns
- Q.36 Select the pair(s) that is/are correctly matched.
 - (A) Lathi Formation Jurassic wood fossils
 - (B) Pinjor Formation Cretaceous ammonoid fossils
 - (C) Panchet Formation Triassic reptile fossils
 - (D) Kota Formation Permian glossopterid fossils
- Q.37 Choose the reaction(s) indicating metamorphism of pelites at T> 600 °C and P< 8 kbar.
 - (A) albite + actinolite \rightarrow hornblende + quartz
 - (B) muscovite + quartz \rightarrow sillimanite + K-feldspar + H₂O
 - (C) muscovite + biotite + quartz + $H_2O \rightarrow sillimanite + melt$
 - (D) albite \rightarrow jadeite + quartz
- Q.38 Select the correct statement(s).
 - (A) Laccoliths are convex upward whereas lopoliths are convex downward bodies
 - (B) Laccoliths can form from any type of magma whereas lopoliths form only from basaltic magma
 - (C) Laccoliths show layered structures whereas lopoliths lack any layering
 - (D) Laccoliths are smaller in dimensions than lopoliths
- Q.39 Select the correct statement(s).
 - (A) Phenocrysts are found in igneous rocks whereas porphyroblasts are found in metamorphic rocks
 - (B) Phenocrysts are indicators of crystallization history whereas porphyroblasts indicate metamorphic history
 - (C) Porphyroblasts are relict grains, relatively larger than matrix minerals in deformed igneous rocks
 - (D) Poikiloblastic texture is found in igneous rocks whereas poikilitic texture is found in metamorphic rocks

GG 10/14

Q.40 Based on the given schematic ternary phase diagram, choose the correct statement(s).



- (A) Point 1 is the thermal minimum in the system.
- (B) The diopside albite join acts as a thermal barrier in the system.
- (C) Point 2 and 3 are ternary eutectics.
- (D) Melt of composition X will give rise to a rock containing nepheline+albite.

SECTION – C NUMERICAL ANSWER TYPE (NAT)

Q. 41 – Q. 50 carry one mark each.

Q.41	The intensity of an earthquake of magnitude 8 on the Richter scale is greater than the intensity of an earthquake of magnitude 5 on the same scale by times.
Q.42	Assume: (i) geothermal gradient = 25 °C/km in the crust, (ii) density of the crustal rocks = 3000 kg/m^3 , and (iii) acceleration due to gravity = 10 m/s^2 . Based on these values, the lithostatic pressure at a point where temperature is 400 °C will be MPa.
Q.43	The radii of A^{+2} and B^- ions are 1.12Å and 1.31Å, respectively. The coordination number of A^{+2} in mineral AB_2 is
Q.44	In a sedimentary rock, the diameters of two grains A and B are 1ϕ and 3ϕ , respectively. The difference in diameters between A and B is mm (rounded off to two decimal places).
Q.45	A light ray passes from mineral A to mineral B having refractive indices of 1.750 and 1.430, respectively. The limiting value of angle of incidence above which the light ray undergoes total internal reflection is degree (rounded off to one decimal place).

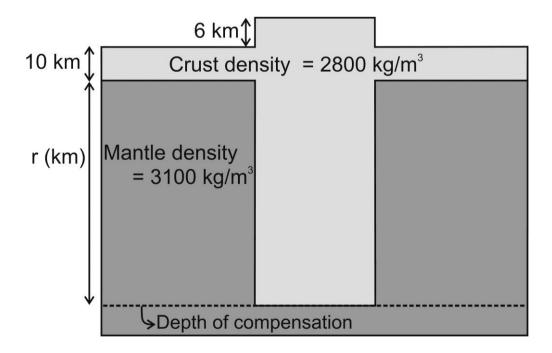
GG 11/14

Q.46 Throw and heave of a bed offset by a normal fault are 100 m and 200 m, respectively. The dip of the fault plane is ______ degree (rounded off to one decimal place).

- Q.47 The difference between Si/O ratios of K-feldspar and olivine is _____ (answer in two decimal places).
- Q.48 If a crystal contains 5 faces and 8 edges, the number of vertices in the crystal is_____.
- Q.49 At a temperature of 298.15 Kelvin, the free energy change of a reaction (ΔG^0) is 19.737 kCal/mole. If the universal gas constant (R) = 1.98717 Calorie/degree/mole, the \log_{10} of the equilibrium constant K is ______ (rounded off to two decimal places).
- Q.50 A normal fault displaces a sandstone bed such that the dip-slip and the strike-slip components are 3 m and 4 m, respectively. The net-slip of the displacement is _____ m.

Q. 51 – Q. 60 carry two marks each.

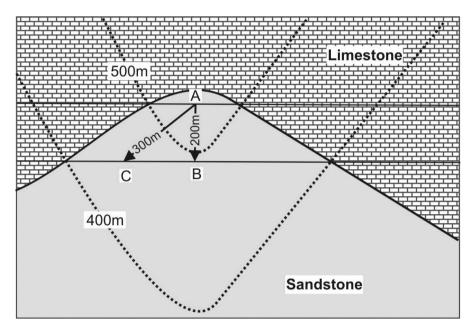
Q.51 In the given diagram, a 6 km high plateau is supported by a crustal root of thickness r. The system is in isostatic equilibrium as per Airy's hypothesis of isostasy. Densities of the crust and the mantle are 2800 kg/m³ and 3100 kg/m³, respectively. Assuming the acceleration due to gravity to be same throughout the region, the thickness of the root (r) is ______ km.



GG 12/14

Q.52 A 50 kg granite boulder gets dislodged from a cliff of height 20 m and undergoes an absolute vertical free fall. If the acceleration due to gravity is 10 m/s², the boulder will hit the ground with a velocity of _____ m/s.

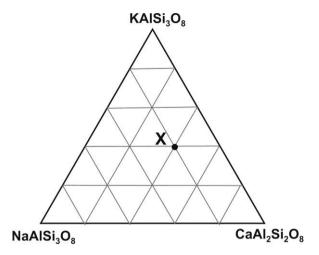
- Q.53 Mass and volume of a fully dried soil sample are 500 g and 250 cm³, respectively. The average density of the particles in the soil sample is 2.5 g/cm³. The void ratio of the soil sample is %.



- Q.55 A tabular ore body of 9 km² area and an average thickness of 9 m has a density of 3000 kg/m³. The tonnage (in million tonnes) of the ore body is ______.
- Q.56 Assume that the orbit of the earth is a circle of radius 150×10^6 km. The gravitational constant and the earth's orbital velocity are given as 6.7×10^{-11} Nm²/kg² and 30×10^3 m/s, respectively. The calculated mass of the sun is _____× 10^{30} kg (rounded off to two decimal places).

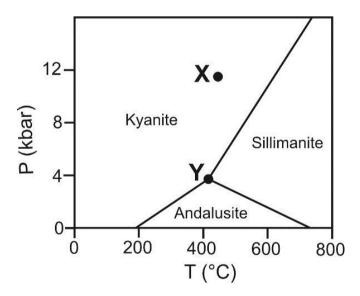
GG 13/14

Q.57 The difference between X_{An} and X_{Ab} in a feldspar represented by X in the given triangular diagram is ______ (answer in one decimal place).



Q.58 Two vertical wells penetrating a confined aquifer are 200 m apart. The water surface elevations in these wells are 35 m and 40 m above a common reference datum. The discharge per unit area through the aquifer is 0.05 m/day. Using Darcy's law, the coefficient of permeability is ______m/day.

Q.59 The given P–T diagram shows the relative stability ranges of andalusite, sillimanite and kyanite. The difference in degrees of freedom at points X and Y is ______.



Q.60 The core and rim compositions of garnet are $(Fe_{0.75}Ca_{0.90}Mn_{1.35})Al_2Si_3O_{12}$ and $(Fe_{0.90}Ca_{1.35}Mn_{0.75})Al_2Si_3O_{12}$, respectively. The difference in mole fractions of spessertine between the core and the rim is ______ (answer in one decimal place).

END OF THE QUESTION PAPER

GG 14/14