Maximum Marks: 100

Time: 3 Hours, 15 Minutes

Instructions:

# SOCIAL STUDIES, Paper-I & II

(English Version)

1.	In the duration of 3 hours, 15 minutes, 15 minutes of time is allotted to r the question paper.	ead
2. 3. 4. 5.	All answers shall be written in the answer booklet only. Question paper consists of 4 Sections and 33 Questions. Internal choice is available in Section IV only. Answers shall be written neatly and legibly.	
	SECTION I 12 × 1 :	= 12
Not	otes: 1. Answer all the questions.	
	2. Each question carries 1 mark.	
1.	What are called 'Duns'?	
2.	Call Center Employee : Service Sector : : Fisherman :?	
3.	Expand A.G.W.	
4.	What is meant by Sex Ratio?	
	1 Turn C	Over

- 5. Mention the most common reasons for males and females to migrate.
- 6. "We will drown, but we will not move!" Who wrote these words and to whom?
- 7. What is the name of the last Tsar of Russia?
- 8. Match the 'Agent Orange' with one of the following:
  - a) Plant Killer
  - b) Silent Spring
  - c) Chipko Movement
- 9. Who succeeded Jawaharlal Nehru as Prime Minister?
- 10. Which International Organization is connected with the given logo?



11. Plot the below information on a bar graph:

Seat share in 1952 Elections

Indian National Congress	364
People's Democratic Front	38

12. Arrange the following from the West to the East:

#### SECTION II

 $8 \times 2 = 16$ 

Notes: 1. Answer all the questions.

- 2. Each question carries 2 marks.
- 13. What is 'Site' in view of Settlements?
- 14. Comment on the conditions of small farmers in India.
- 15. Based on the information given below, write your observations.

**Employment in Various Sectors** 

Year	Agriculture	Industry	Services
1972-73	74%	11%	15%
2009–10	53%	22%	25%

3 Turn Over

16. Observe the given map:



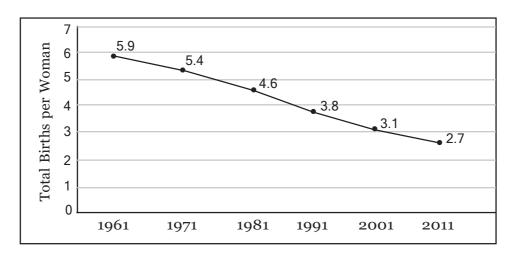
Que.: Name any four states in which migration takes place.

- 17. Write any two benefits of Lok Adalat.
- 18. What is meant by Coalition Government?
- 19. How many States and Union Territories are there in India today?
- 20. Appreciate the 'Meira Paibi Movement'.

Notes: 1. Answer all the questions.

- 2. Each question carries 4 marks.
- 21. Explain Environment's Source Function and Sink Function.
- 22. Why are the people migrating from rural areas to urban areas?
- 23. Write your observations from the given graph.

Fertility Rate in India 1961 – 2011



- 24. Explain the uses of Public Distribution System.
- 25. What are the immediate causes of the First and Second World Wars?
- 26. What were the difficulties faced in the conduct of First General Elections in India?

5 Turn Over

27. Observe the given map and answer the following questions.



- i) Who occupied more region?
- ii) Name the river in the map.
- 28. The Twentieth Century is called 'The Age of Extremes'. Why?

SECTION IV

 $5 \times 8 = 40$ 

Notes: 1. Answer all the questions.

- 2. Each question carries 8 marks.
- 3. Each question has internal choice.
- 29. a) What are the differences between Eastern Coastal Plain and Western Coastal Plain?

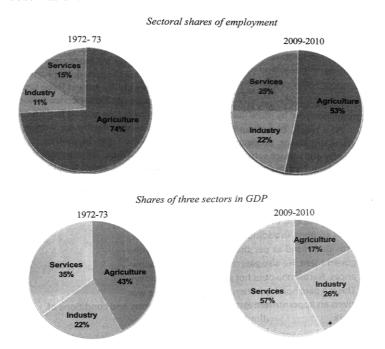
OR

- b) In What ways was the emergency period a set back to Indian democracy.
- 30. a) Explain about the impact of Globalization on India.

OR

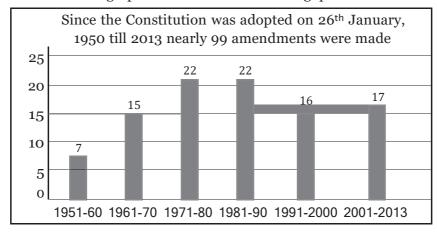
b) Explain about the relations between India and China.

31. a) Plot the information given in the following pie graphs in a table and write your observation.



OR

b) Observe the graph and answer the following questions:



- i) How many amendments were made till 2013?
- ii) In which decades, more amendments were made?
- iii) In which year did the Constitution come into force?
- iv) Show the particulars given in the graph in tabular form.

7 Turn Over

### 

21F	E & 2	22E				
32.	a)	Increasing urbanization is not just about greater opportunities for people and economy. It aslo results in many problems - Comment.				
				OR		
	b)	"Wa	ır is a	lways destructive". Comment.		
33.	A)	Loc	ate th	e following in the given outline	e map	of India
		a)	i)	Vindhya Ranges		
			ii)	Krishna River		
			iii)	Sikkim		
			iv)	Thar Desert		
				OR		
		b)	i)	Aravalis		
			ii)	Godavari River		
			iii)	Andaman & Nicobar Islands		
			iv)	Tropic of Cancer		
	B)	Loc	ate th	e following in the given outline	map	of World.
		a)	i)	Bay of Bengal	ii)	Turkey
			iii)	Australia	iv)	Germany
				OR		
		b)	i)	Indian Ocean	ii)	Nigeria
			iii)	Vietnam	iv)	France

#### **SSC PUBLIC EXAMINATIONS**

### **SOCIAL STUDIES - MARKS DIVISION**

## (PAPER I & II)

Time: 3.15 min	Max Marks: 100

### **SECTION I (OBJECTIVE QUESTIONS):**

NO OF QUESTIONS (1-12)	SYLLABUS	MARKS
6	Paper I (Lessons 1 -12)	6 X 1 = 6Marks
6	Paper II (Lessons 13 -22)	6 X 1 = 6Marks
		TOTAL: 12 x 1 = 12M

### **SECTION II (VERY SHORT ANSWER QUESTIONS):**

NO OF QUESTIONS (13-20)	SYLLABUS	MARKS
4	Paper I (Lessons 1 -12)	4 X 2 = 8 Marks
4	Paper II (Lessons 13 -22)	4 X 2 = 8 Marks
		TOTAL: 8 x 2 = 16 M

#### **SECTION III (SHORT ANSWER QUESTIONS)**

NO OF QUESTIONS(21-28)	SYLLABUS	MARKS
4	Paper I (Lessons 1 -12)	4 X 4 = 16Marks
4	Paper II (Lessons 13 -22)	4 X 4 = 16Marks
		TOTAL: 8 x 4 = 32M

#### **SECTION IV (ESSAY TYPE QUESTIONS)**

NO OF QUESTIONS(29-33)	SYLLABUS	MARKS
2	Paper I (Lessons 1 -12)	2 X 8 = 16Marks
2	Paper II (Lessons 13 -22)	2 X 8 = 16Marks
1 (MAP POINTING) (Q 33A & 33 B)	Paper I & Paper II (LESSONS 1 – 12 & 13 - 22)	4 + 4 = 8 Marks
		TOATAL: 5 X 8 = 40 M

### **SECTION WISE QUSTIONS & MARKS:**

SECTION	QUESTION NO	MARKS
1	1 - 12	12 X 1 = 12 M
II	13 - 20	8 X 2 = 16 M
III	21 - 28	8 X 4 = 32 M
IV	29 - 33	5 X 8 = 40 M
	TOTAL: 33 QUESTIONS	100 MARKS

#### WEIGHTAGE FOR ACADEMIC STANDARDS:

ACADEMIC STANDARD	WEIGHTAGE	MARKS
I (CONCEPTUAL UNDERSTANDING)	40%	40
II (INTERPRETATION)	10%	10
III (INFORMATION SKILLS)	15%	15
IV (CURRENT ISSUES)	10%	10
V(MAPPING SKILLS)	15%	15
VI (APPRECIATION & SENSITIVITY)	10%	10
	TOTAL: 100%	100 MARKS